
Climate Health Adaptation Planning in Michigan

Instructions

Work with your table to answer the following questions. In the sidebar, jot down the key themes of your group discussion.

1. What climate impacts have you seen in your community? Has there been an impact to public health?



2. Has your community had meaningful conversations about climate change? Are these issues difficult to bring up in your community? Why or why not?

M not SINE, I'M Whink ing in MMinito



Your Key Themes:









Climate Health Adaptation Planning in Michigan

Instructions

tros

NIN

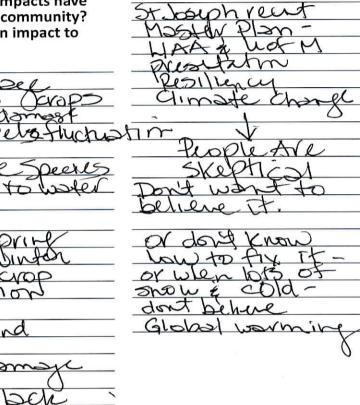
ia

Work with your table to answer the following questions. In the sidebar, jot down the key themes of your group discussion.

1. What climate impacts have you seen in your community? Has there been an impact to public health?

New SIST

2. Has your community had meaningful conversations about climate change? Are these issues difficult to bring up in your community? Why or why not?





Your Key Themes:



Flooding in the Grand River (below), 2013.





Climate Health Adaptation Planning in Michigan

Kun a

10005

mosaum

Instructions

Work with your table to answer the following questions. In the sidebar, jot down the key themes of your group discussion.

1. What climate impacts have you seen in your community? Has there been an impact to public health?

BEACH ERUSION FLOOD PLAIN BROD DAMAGE -

STANDING WATER HARBORS

COOLING CENTERS

Ruther Averts

2. Has your community had meaningful conversations about climate change? Are these issues difficult to bring up in your community? Why or why not?

WE HAVE DISCUSSED

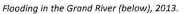
IN NILES

NOT REALLY A TOPIC



Your Key Themes:










Climate Health Adaptation Planning in Michigan

Instructions

Work with your table to answer the following questions. In the sidebar, jot down the key themes of your group discussion.

1. What climate impacts have you seen in your community? Has there been an impact to public health?

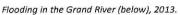
I can't say there is a direct correlation between climate change and the issues but water quality related to ecoli and lower rivers and beaches 2. Has your community had meaningful conversations about climate change? Are these issues difficult to bring up in your community? Why or why not?





Your Key Themes:









A: EXTREME HEAT SCENARIO

The year is 2050. Average air temperatures in your Michigan community have risen approximately 5 degrees F. It's early August and 30 days have already exceeded 90 degrees this year -11 of those occurred consecutively, culminating in a county-wide heat emergency. The past two days have climbed above 100 degrees. Nighttime cooling has diminished, with evening lows in the mid-80s, making it very difficult for residents to cool down. A number of residents have been hospitalized due to heatstroke and heat exhaustion.

Warmer temperatures have increased electricity demand for cooling and are causing a significant financial burden on families and businesses. Coupled with the heat, a partial power outage has knocked out air conditioning systems, putting the county's most vulnerable residents, from the elderly to the young, at risk. Unfortunately, many of the most vulnerable populations do not live or work in air-conditioned environments.

B: HEAVY RAIN AND FLOODING SCENARIO

It is the year 2050 and average annual precipitation in your Michigan community has increased by 3 inches, with the majority of the increase concentrated in the spring and fall. Twenty-five year storms now occur on average every other year, exceeding the capacity of storm sewer infrastructure and allowing polluted runoff into nearby rivers and lakes.

This February, an early thaw due to unusually warm weather was compounded by a heavy precipitation event, leading to urban flooding. Ten inches of rain fell, 5 of which came in the first six hours. Runoff resulting from this intense rainfall, compounded by heavy snow-pack melt and frozen soils, has flooded areas of the community that have not been flooded for decades.

So far, your county has incurred \$60 million in road and bridge damage alone and another \$6 million in property damages. Nearly 500 homes and over 20 businesses were damaged by floodwaters. There have also been reports of cars stuck in flooded underpasses and businesses having to pump water out of their stores. Much of your community is without power due to the wind and lightning impacts connected with the severe storm system that passed through the area. The majority of the 80,000 electricity customers lost power.



C: SEVERE DROUGHT AND WILDFIRE SCENARIO

The year is 2050 and recent droughts have been longer and more severe than in the past. This summer's drought has resulted in a decline of water quality in lakes and streams and increases in insect infestations and plant disease, stressing forests and native species. Droughts as well as invasive species have increased the risk and prevalence of wildfires in the region. Over 90 percent of your rural county is forested. With longer wildfire seasons, the existing firefighting capacity is being stressed.

It is April and a large wildfire is ripping through the community. Three weeks in, the wildfire has already burned 25,000 acres, destroying 70 homes and multiple power lines, with total damages estimated at almost \$50 million. All county fire departments have responded, as well as fire departments from neighboring counties and MDNR.

Required evacuation is in effect for portions of several townships. Unfortunately there is only one active siren in the county, but broadcasts have also been made over television and radio. County wide, the particulate matter due to smoke is of particular concern for residents with pre-existing health conditions.



D: WINTER STORM SCENARIO

It's March 2050 and the average number of days below freezing has declined steadily. However, the severity and damage resulting from winter storms has increased. Reduced lake ice coverage and lake warming has resulted in more lake-effect snow, ice and sleet for your Michigan community.

Eight of the past 10 winters have seen severe winter storms, resulting in economic disruptions, power outages, high costs of cleanup, and business disruption. Primary roads, including major arterials, are in poor condition due to an increase in freeze-thaw events. Some local roads are even impassable.

In the past week, an ice storm hit your community, downing tree limbs and power lines, blocking roads, and causing widespread power outages. Approximately 1,000 homes and 40 businesses sustained damage or are without power, with losses estimated at nearly \$1 million. A nearby nursing home has been using backup power now for 18 hours and is without running water.



Note: Scenarios used in this exercise were developed based on GLISA regional climate summaries and historic severe weather events in Michigan.



Climate change will likely impact all corners of the globe. However, each community and population within that community may experience these impacts differently. Impacts of climate change vary based on time of year, relative geography, resilience of the community, public infrastructure, demographics, and emergency response measures in place. Some of these factors cannot be changed, however, many of them can.

The **GOAL** of this exercise is to develop solutions to a series of potential climate future scenarios, which include (a) an Extreme Heat Scenario, (b) a Heavy Rain and Flooding Scenario, (c) a Drought and Wildfire Scenario, and (d) a Winter Storm Scenario. As a group, please discuss short-term and longterm resilience solutions as they relate to your scenario.

Discussion Questions

1.) Identify short-term concerns and solutions. Please consider the following:

1a) What are the most immediate needs to address?

- What are the primary public health concerns?
- Who are the most vulnerable populations?
- Is there critical infrastructure at risk?

hypothermic medica emerce Services children ISSUES rovel -accidents

1b) Are there overlapping areas of responsibility? How can resources, personnel, and communications be maximized to avoid duplication of services and maximize their effectiveness?

neighborhood associations meals on wheel community nurses

2. Identify strategies for increasing resilience and longterm recovery. Please consider the following:

2a) What key infrastructure investments are necessary to reduce vulnerabilities? <u>investing</u> in techolog

2b) What community initiatives are already addressing these types of issues?

road

How can these efforts be expanded?

intrastructure,


• Who else should be included?

love Inc ministrie community Groups

2c) Are there opportunities for new efforts? Consider a range of options, such as natural resources, economic impacts, health, energy, and infrastructure opportunities.

2d) How can our hazard mitigation planning and land use planning be better integrated?

ON - WOLKINO



3. Report Out! Select one team member to:

- · Read your group's scenario.
- Quickly summarize key strategies for increasing resilience and longterm recovery.
- List the top 3-5 projects based on your group's prioritization.







A: EXTREME HEAT SCENARIO

The year is 2050. Average air temperatures in your Michigan community have risen approximately 5 degrees F. It's early August and 30 days have already exceeded 90 degrees this year – 11 of those occurred consecutively, culminating in a county-wide heat emergency. The past two days have climbed above 100 degrees. Nighttime cooling has diminished, with evening lows in the mid-80s, making it very difficult for residents to cool down. A number of residents have been hospitalized due to heatstroke and heat exhaustion.

Warmer temperatures have increased electricity demand for cooling and are causing a significant financial burden on families and businesses. Coupled with the heat, a partial power outage has knocked out air conditioning systems, putting the county's most vulnerable residents, from the elderly to the young, at risk. Unfortunately, many of the most vulnerable populations do not live or work in air-conditioned environments.



B: HEAVY RAIN AND FLOODING SCENARIO

It is the year 2050 and average annual precipitation in your Michigan community has increased by 3 inches, with the majority of the increase concentrated in the spring and fall. Twenty-five year storms now occur on average every other year, exceeding the capacity of storm sewer infrastructure and allowing polluted runoff into nearby rivers and lakes.

This February, an early thaw due to unusually warm weather was compounded by a heavy precipitation event, leading to urban flooding. Ten inches of rain fell, 5 of which came in the first six hours. Runoff resulting from this intense rainfall, compounded by heavy snow-pack melt and frozen soils, has flooded areas of the community that have not been flooded for decades.

So far, your county has incurred \$60 million in road and bridge damage alone and another \$6 million in property damages. Nearly 500 homes and over 20 businesses were damaged by floodwaters. There have also been reports of cars stuck in flooded underpasses and businesses having to pump water out of their stores. Much of your community is without power due to the wind and lightning impacts connected with the severe storm system that passed through the area. The majority of the 80,000 electricity customers lost power.



C: SEVERE DROUGHT AND WILDFIRE SCENARIO

The year is 2050 and recent droughts have been longer and more severe than in the past. This summer's drought has resulted in a decline of water quality in lakes and streams and increases in insect infestations and plant disease, stressing forests and native species. Droughts as well as invasive species have increased the risk and prevalence of wildfires in the region. Over 90 percent of your rural county is forested. With longer wildfire seasons, the existing firefighting capacity is being stressed.

It is April and a large wildfire is ripping through the community. Three weeks in, the wildfire has already burned 25,000 acres, destroying 70 homes and multiple power lines, with total damages estimated at almost \$50 million. All county fire departments have responded, as well as fire departments from neighboring counties and MDNR.

Required evacuation is in effect for portions of several townships. Unfortunately there is only one active siren in the county, but broadcasts have also been made over television and radio. County wide, the particulate matter due to smoke is of particular concern for residents with pre-existing health conditions.



D: WINTER STORM SCENARIO

It's March 2050 and the average number of days below freezing has declined steadily. However, the severity and damage resulting from winter storms has increased. Reduced lake ice coverage and lake warming has resulted in more lake-effect snow, ice and sleet for your Michigan community.

Eight of the past 10 winters have seen severe winter storms, resulting in economic disruptions, power outages, high costs of cleanup, and business disruption. Primary roads, including major arterials, are in poor condition due to an increase in freeze-thaw events. Some local roads are even impassable.

In the past week, an ice storm hit your community, downing tree limbs and power lines, blocking roads, and causing widespread power outages. Approximately 1,000 homes and 40 businesses sustained damage or are without power, with losses estimated at nearly \$1 million. A nearby nursing home has been using backup power now for 18 hours and is without running water.



Note: Scenarios used in this exercise were developed based on GLISA regional climate summaries and historic severe weather events in Michigan.

Climate Health Adaptation Planning in Michigan Training for Local Planners and Decision Makers



Climate Health

Adaptation Planning

Climate change will likely impact all corners of the globe. However, each community and population within that community may experience these impacts differently. Impacts of climate change vary based on time of year, relative geography, resilience of the community, public infrastructure, demographics, and emergency response measures in place. Some of these factors cannot be changed, however, many of them can.

The GOAL of this exercise is to develop solutions to a series of potential climate future scenarios, which include (a) an Extreme Heat Scenario, (b) a Heavy Rain and Flooding Scenario, (c) a Drought and Wildfire Scenario, and (d) a Winter Storm Scenario. As a group, please discuss short-term and longterm resilience solutions as they relate to your scenario.

Discussion Questions WINTER STORM 1.) Identify short-term concerns and solutions. Please consider the following:

1a) What are the most immediate needs to address?

- What are the primary public health concerns?
- Who are the most vulnerable populations?
- Is there critical infrastructure at risk?


FROSTALTE, FROETING ASTATION, APPESSTO FOOD ECDERLY, PORR, MILLDAG iterior carb UTICITE POWER, EMERGENCY PERSONNER

1b) Are there overlapping areas of responsibility? How can resources, personnel, and communications be maximized to avoid duplication of services and maximize their effectiveness?

LUCAL EMERGENCY PREPAREDNES PLONS POWED Co's RED GROSS

2. Identify strategies for increasing resilience and longterm recovery. Please consider the following:

2a) What key infrastructure investments are necessary to reduce vulnerabilities?



2b) What community initiatives are already addressing these types of issues?

- How can these efforts be expanded?
- Who else should be included?

EMERGENCY PREPARED WESS VA


LOJACENT COTOM PLANS FULLES Red Cross

2c) Are there opportunities for new efforts? Consider a range of options, such as natural resources, economic impacts, health, energy, and infrastructure opportunities.

BURY LITILINES

2d) How can our hazard mitigation planning and land use planning be better integrated?

WORK WITH ADJUNING COMMUNITESS



3. Report Out! Select one team member to:

- Read your group's scenario.
- Ouickly summarize key strategies for increasing resilience and longterm recovery.
- List the top 3-5 projects based on your group's prioritization.





A: EXTREME HEAT SCENARIO

The year is 2050. Average air temperatures in your Michigan community have risen approximately 5 degrees F. It's early August and 30 days have already exceeded 90 degrees this year – 11 of those occurred consecutively, culminating in a county-wide heat emergency. The past two days have climbed above 100 degrees. Nighttime cooling has diminished, with evening lows in the mid-80s, making it very difficult for residents to cool down. A number of residents have been hospitalized due to heatstroke and heat exhaustion.

Warmer temperatures have increased electricity demand for cooling and are causing a significant financial burden on families and businesses. Coupled with the heat, a partial power outage has knocked out air conditioning systems, putting the county's most vulnerable residents, from the elderly to the young, at risk. Unfortunately, many of the most vulnerable populations do not live or work in air-conditioned environments.



B: HEAVY RAIN AND FLOODING SCENARIO

It is the year 2050 and average annual precipitation in your Michigan community has increased by 3 inches, with the majority of the increase concentrated in the spring and fall. Twenty-five year storms now occur on average every other year, exceeding the capacity of storm sewer infrastructure and allowing polluted runoff into nearby rivers and lakes.

This February, an early thaw due to unusually warm weather was compounded by a heavy precipitation event, leading to urban flooding. Ten inches of rain fell, 5 of which came in the first six hours. Runoff resulting from this intense rainfall, compounded by heavy snow-pack melt and frozen soils, has flooded areas of the community that have not been flooded for decades.

So far, your county has incurred \$60 million in road and bridge damage alone and another \$6 million in property damages. Nearly 500 homes and over 20 businesses were damaged by floodwaters. There have also been reports of cars stuck in flooded underpasses and businesses having to pump water out of their stores. Much of your community is without power due to the wind and lightning impacts connected with the severe storm system that passed through the area. The majority of the 80,000 electricity customers lost power.



C: SEVERE DROUGHT AND WILDFIRE SCENARIO

The year is 2050 and recent droughts have been longer and more severe than in the past. This summer's drought has resulted in a decline of water quality in lakes and streams and increases in insect infestations and plant disease, stressing forests and native species. Droughts as well as invasive species have increased the risk and prevalence of wildfires in the region. Over 90 percent of your rural county is forested. With longer wildfire seasons, the existing firefighting capacity is being stressed.

It is April and a large wildfire is ripping through the community. Three weeks in, the wildfire has already burned 25,000 acres, destroying 70 homes and multiple power lines, with total damages estimated at almost \$50 million. All county fire departments have responded, as well as fire departments from neighboring counties and MDNR.

Required evacuation is in effect for portions of several townships. Unfortunately there is only one active siren in the county, but broadcasts have also been made over television and radio. County wide, the particulate matter due to smoke is of particular concern for residents with pre-existing health conditions.



D: WINTER STORM SCENARIO

It's March 2050 and the average number of days below freezing has declined steadily. However, the severity and damage resulting from winter storms has increased. Reduced lake ice coverage and lake warming has resulted in more lake-effect snow, ice and sleet for your Michigan community.

Eight of the past 10 winters have seen severe winter storms, resulting in economic disruptions, power outages, high costs of cleanup, and business disruption. Primary roads, including major arterials, are in poor condition due to an increase in freeze-thaw events. Some local roads are even impassable.

In the past week, an ice storm hit your community, downing tree limbs and power lines, blocking roads, and causing widespread power outages. Approximately 1,000 homes and 40 businesses sustained damage or are without power, with losses estimated at nearly \$1 million. A nearby nursing home has been using backup power now for 18 hours and is without running water.



Note: Scenarios used in this exercise were developed based on GLISA regional climate summaries and historic severe weather events in Michigan.



Climate change will likely impact all corners of the globe. However, each community and population within that community may experience these impacts differently. Impacts of climate change vary based on time of year, relative geography, resilience of the community, public infrastructure, demographics, and emergency response measures in place. Some of these factors cannot be changed, however, many of them can.

The **GOAL** of this exercise is to develop solutions to a series of potential climate future scenarios, which include (a) an Extreme Heat Scenario, (b) a Heavy Rain and Flooding Scenario, (c) a Drought and Wildfire Scenario, and (d) a Winter Storm Scenario. As a group, please discuss short-term and longterm resilience solutions as they relate to your scenario.

Discussion Questions

1.) Identify short-term concerns and solutions. Please consider the following:

1a) What are the most immediate needs to address?

- What are the primary public health concerns?
- Who are the most vulnerable populations?
- Is there critical infrastructure at risk?

Power out energe. Selvice The 0211 road

Climate Health Adaptation Planning in Michigan Training for Local Planners and Decision Makers

1b) Are there overlapping areas of responsibility? How can resources, personnel, and communications be maximized to avoid duplication of services and maximize their effectiveness?

- hozard 2. Identify strategies for COVIL increasing resilience and long- YR24 term recovery. Please consider for the following: ctr

2a) What key infrastructure effective investments are necessary to reduce vulnerabilities?

Im

2b) What community initiatives are already addressing these types of Sup issues?


- How can these efforts be expanded?
- · Who else should be included?

have instru ow, 2c) Are there opportunities for new efforts? Consider a range of options, such as natural resources, economic impacts, health, energy, and infrastructure opportunities.

2d) How can our hazard mitigation planning and land use planning be better integrated?

Makine, Su

Comm



3. Report Out! Select one team member to:

rd.

- Read your group's scenario.
- Quickly summarize key strategies for increasing resilience and longterm recovery.
- List the top 3-5 projects based on your group's prioritization.





A: EXTREME HEAT SCENARIO

The year is 2050. Average air temperatures in your Michigan community have risen approximately 5 degrees F. It's early August and 30 days have already exceeded 90 degrees this year – 11 of those occurred consecutively, culminating in a county-wide heat emergency. The past two days have climbed above 100 degrees. Nighttime cooling has diminished, with evening lows in the mid-80s, making it very difficult for residents to cool down. A number of residents have been hospitalized due to heatstroke and heat exhaustion.

Warmer temperatures have increased electricity demand for cooling and are causing a significant financial burden on families and businesses. Coupled with the heat, a partial power outage has knocked out air conditioning systems, putting the county's most vulnerable residents, from the elderly to the young, at risk. Unfortunately, many of the most vulnerable populations do not live or work in air-conditioned environments.

B: HEAVY RAIN AND FLOODING SCENARIO

It is the year 2050 and average annual precipitation in your Michigan community has increased by 3 inches, with the majority of the increase concentrated in the spring and fall. Twenty-five year storms now occur on average every other year, exceeding the capacity of storm sewer infrastructure and allowing polluted runoff into nearby rivers and lakes.

This February, an early thaw due to unusually warm weather was compounded by a heavy precipitation event, leading to urban flooding. Ten inches of rain fell, 5 of which came in the first six hours. Runoff resulting from this intense rainfall, compounded by heavy snow-pack melt and frozen soils, has flooded areas of the community that have not been flooded for decades.

So far, your county has incurred \$60 million in road and bridge damage alone and another \$6 million in property damages. Nearly 500 homes and over 20 businesses were damaged by floodwaters. There have also been reports of cars stuck in flooded underpasses and businesses having to pump water out of their stores. Much of your community is without power due to the wind and lightning impacts connected with the severe storm system that passed through the area. The majority of the 80,000 electricity customers lost power.



C: SEVERE DROUGHT AND WILDFIRE SCENARIO

The year is 2050 and recent droughts have been longer and more severe than in the past. This summer's drought has resulted in a decline of water quality in lakes and streams and increases in insect infestations and plant disease, stressing forests and native species. Droughts as well as invasive species have increased the risk and prevalence of wildfires in the region. Over 90 percent of your rural county is forested. With longer wildfire seasons, the existing firefighting capacity is being stressed.

It is April and a large wildfire is ripping through the community. Three weeks in, the wildfire has already burned 25,000 acres, destroying 70 homes and multiple power lines, with total damages estimated at almost \$50 million. All county fire departments have responded, as well as fire departments from neighboring counties and MDNR.

Required evacuation is in effect for portions of several townships. Unfortunately there is only one active siren in the county, but broadcasts have also been made over television and radio. County wide, the particulate matter due to smoke is of particular concern for residents with pre-existing health conditions.



D: WINTER STORM SCENARIO

It's March 2050 and the average number of days below freezing has declined steadily. However, the severity and damage resulting from winter storms has increased. Reduced lake ice coverage and lake warming has resulted in more lake-effect snow, ice and sleet for your Michigan community.

Eight of the past 10 winters have seen severe winter storms, resulting in economic disruptions, power outages, high costs of cleanup, and business disruption. Primary roads, including major arterials, are in poor condition due to an increase in freeze-thaw events. Some local roads are even impassable.

In the past week, an ice storm hit your community, downing tree limbs and power lines, blocking roads, and causing widespread power outages. Approximately 1,000 homes and 40 businesses sustained damage or are without power, with losses estimated at nearly \$1 million. A nearby nursing home has been using backup power now for 18 hours and is without running water.



Note: Scenarios used in this exercise were developed based on GLISA regional climate summaries and historic severe weather events in Michigan.

Climate Health Adaptation Planning in Michigan *Training for Local Planners and Decision Makers*



Climate Health Adaptation Planning

in Michigan

Climate change will likely impact all corners of the globe. However, each community and population within that community may experience these impacts differently. Impacts of climate change vary based on time of year, relative geography, resilience of the community, public infrastructure, demographics, and emergency response measures in place. Some of these factors cannot be changed, however, many of them can.


The **GOAL** of this exercise is to develop solutions to a series of potential climate future scenarios, which include (a) an Extreme Heat Scenario, (b) a Heavy Rain and Flooding Scenario, (c) a Drought and Wildfire Scenario, and (d) a Winter Storm Scenario. As a group, please discuss short-term and longterm resilience solutions as they relate to your scenario.

Discussion Questions


1.) Identify short-term concerns and solutions. Please consider the following:

1a) What are the most immediate needs to address?

- What are the primary public health concerns?
- Who are the most vulnerable populations?
- Is there critical infrastructure at risk?




1b) Are there overlapping areas of responsibility? How can resources, personnel, and communications be maximized to avoid duplication of services and maximize their effectiveness?




2. Identify strategies for increasing resilience and longterm recovery. Please consider the following:

2a) What key infrastructure investments are necessary to reduce vulnerabilities?




2b) What community initiatives are already addressing these types of issues?

- How can these efforts be expanded?
- Who else should be included?



2c) Are there opportunities for new efforts? Consider a range of options, such as natural resources, economic impacts, health, energy, and infrastructure opportunities.



2d) How can our hazard mitigation planning and land use planning be better integrated?





3. Report Out! Select one team member to:

- Read your group's scenario.
- Quickly summarize key strategies for increasing resilience and longterm recovery.
- List the top 3-5 projects based on your group's prioritization.







The MI-CHAP Strategic Plan was developed in 2010 to prepare the Michigan Public Health System to address the health consequences of climate change in a coordinated manner. The System includes the state and local health departments, and parts of government, academia, health care, professional organizations, non-profits and others whose work relates to public health and/or the environment. This planning effort built a statewide vision with a diverse, large group representing multiple perspectives and expertise. The original Plan's goals and priorities remain relevant. However, the 2016-2021 Plan Update will specify which health outcomes, adaptations, and vulnerable people and places will be the focus of Program activities over this time period.

The Plan Goals are:

Goal #1: Climate change will be recognized as a public health issue and integrated into public health practice.

Goal #2: Public health agencies will have the resources, tools and activities for responding to climate change impacts integrated/included in their existing programs.

Goal #3: Vulnerable populations and their needs will be explicitly considered in programs and policies addressing health impacts associated with climate change.

The Priority Health Outcomes of concern are:

1) Heat-related illness (and mortality)

2) Respiratory disease exacerbation (esp. asthma) related to poor air quality and increased pollen

- 3) Water-borne diseases (esp. related to rain events and runoff)
- Vector-borne diseases (Lyme and West Nile)

5) Carbon Monoxide poisoning and other injuries related to extreme weather events



The *MDHHS Climate and Health Program* has monitored the magnitude and distribution of these outcomes in Michigan, identified key vulnerabilities, and characterized the current and projected changes in climate across Michigan. See *Michigan Climate and Health Report* for details (Cameron et. Al, 2015). The Program constructed maps to guide its work with Michigan communities to understand the factors influencing their risk. These maps indicate where we may find the people and places that are most vulnerable, and can help identify risk factors that may be amenable to intervention. The Program has reviewed the literature to determine which interventions have been shown to be effective.

Why we need your input:

Over the next year, the Program will identify and design activities meant to reduce the top three priority health outcomes in vulnerable Michigan communities. These intervention activities will be carried out over the next five years, and evaluated for their effectiveness.

These activities can only succeed if they make sense and are acceptable to the community. We need your local knowledge and expertise to advise us as we choose the activities we will commit to for the next five years. We also need your help in identifying partners who would be willing to work with us to implement the interventions in your communities.

During the activity you will: 1. Review handouts summarizing the health outcomes of most concern, potential vulnerabilities, and examples of interventions. 2. Complete an exercise to identify which interventions are most needed, why they are important, who should be involved, and how they might be implemented.



The MI-CHAP strategic plan and additional Michigan related climate and health information can be found at www.michigan.gov/climateandhealth



Activity 3: Guidance on the MI-CHAP Adaptation Plan Climate Health Adaptation Planning in Michigan

Proposed Adaptation Feedback Activity:

MICHAP needs your input to help determine their activities for the next five years. They must choose and implement interventions to reduce the harm to public health that can occur from the following climate-related environmental conditions: heat waves, poor air quality, and poor water quality.

Your working group will be assigned one of the health outcomes mentioned above to focus on for this exercise. **Choose one person to record your groups discussion in the spaces provided.**

For your group's Health Outcome, consider the following and record the response from the different jurisdictions represented in your group (additional space on health outcome sheet):

1. Is there a need for intervention in your community related to your assigned health outcome? Explain (Consider what vulnerabilities might exist or if there are any currently ongoing activities related to those health outcomes)

I am not working in any community, I am not able to

- 2. If there is a need, which interventions would you support? (Indicate whether the intervention would be educational, emergency response, landscape changes, or policy and any specific intervention examples that you can think of related to that category) \ wall a (a well as my cammun th) would prodoby Support emory of a well as my cammun th) would prodoby Caluattion would be hard a well and a work and a
- 3. Are there partners willing and able to support the intervention(s)? Please list.
- 4. Are the selected interventions feasible? (Consider political, resource, mandate, or technical capacity realities.)



Climate Health Adaptation Planning in Michigan

1) Outcome: Heat illness

Background:

Extreme heat causes more deaths in the US than any other extreme weather event. Warmer temperatures and heat waves can lead to heat stress illness, especially in persons whose bodies are already impaired by other health conditions.

Vulnerable People: elderly, low income, with chronic diseases; outdoor workers

<u>Vulnerable Places</u>: urban areas with impervious surfaces, lack of trees or green space, older housing stock, low air conditioner prevalence

Key Partners: Aging services; Emergency planners; Weather media; Community planners

Examples of Potential Interventions:

a) *Educational*: messaging on heat stress recognition and personal protective behaviors; factsheets and handouts; trainings for public, neighborhood leaders, or local officials

b) *Emergency Response*: monitoring Emergency Departments for increasing cases, to trigger health alerts; opening and promoting the use of cooling centers; organizing neighborhood level warnings, neighbor check-ins, or transportation to cooling centers

c) Landscape Actions: reducing urban heat island by increasing tree canopy and green spaces

d) *Policy:* regulations or ordinances to guide infrastructure changes that reduce ambient and indoor heat, such as building codes requiring reflective roofs (zoning ordinance, building codes, health codes, etc.); include green infrastructure requirements to increase tree canopy, green space, other heat island-reducing strategies in master, recreation, or transportation plans



2) Outcome: Respiratory Conditions

Background:

Particulate and ozone emissions can contribute to poor air quality that makes breathing more difficult, especially for people with asthma or other conditions. Pollen from ragweed and other plants can also trigger breathing problems in allergic individuals. Increasing temperatures are predicted to make both emissions and pollen concentrations worse.

Vulnerable People: young children, elderly, low income, those with cardiorespiratory diseases especially asthma

<u>Vulnerable Places</u>: urban areas, high ozone and particulate areas; areas with high ragweed density or heavy pollen production; high traffic density areas

<u>Key partners</u>: Asthma Program and Coalitions; Weather media; Community Planners; Local Public Health Departments

Examples of Potential Interventions:

a) *Educational*: messaging on protective personal behaviors during poor air quality days; factsheets and handouts; trainings for public, neighborhood leaders, or local officials

b) *Emergency Response*: Emergency Departments and Air Quality monitoring to trigger health alerts, organizing neighborhood level warnings, neighbor check-ins, or transportation to health care; school, athletic and daycare policies restricting outdoor activities during Air Quality Alert days (or should this be under Policy ?

c) *Landscape Actions*: Pollen/ragweed reduction by regular mowing of public areas; promotion of use of lowallergenic tree and ornamental plantings in public spaces (could these also be local policies)?

c) *Policy*: Clean energy initiatives, Complete Streets (reduction in vehicle traffic emissions by promoting nonmotorized transportation); altering fleet management (reducing vehicle use, filling gas tanks during Alerts)



3) Outcome: Water-borne diseases

Background:

Waterborne diseases (WBD) include illnesses caused by pathogens in untreated sewage such as giardiasis, cryptosporidiosis, salmonellosis, etc. Exposure can occur by drinking contaminated water or by exposure via swimming. Also included are Legionellosis, caused by inhalation of mists from contaminated water; and toxicosis from ingesting water containing cyanotoxins produced by Harmful Algal Blooms.

Vulnerable People: very young, elderly, low income, with chronic diseases

<u>Vulnerable Places</u>: high private well & septic use; flood plain; old urban areas w. combined and/or inadequate sewer systems; high livestock density nearby

<u>Key partners</u>: Local Health Department Environmental Health Officers and sanitarians; Watershed Councils; Environmental groups; Community Planners

Examples of Potential Interventions:

a) *Educational:* messaging to promote individual well testing, wellhead protection and septic system maintenance; avoidance of Harmful Algal Blooms; factsheets and handouts; trainings for public, neighborhood leaders, or local officials

b) *Emergency Response*: Monitoring extreme rain events and flooding, Combined Sewer Overflows, and Harmful Algal Blooms to trigger health alerts; monitoring of cases of WBD reported to local health departments

c) Landscape actions: Building rain gardens and bioswales to reduce runoff; install vegetation buffers around agricultural, recreational (golf courses), or residences to reduce runoff

d) *Policy*: Requiring regular inspection/testing of private wells and septic systems; connecting residential areas to community drinking water systems and storm sewer systems; codify green infrastructure (zoning ordinance, building codes, health codes, etc.); include green infrastructure requirements run-off reducing strategies in master, recreation, or transportation plans.



The MI-CHAP Strategic Plan was developed in 2010 to prepare the Michigan Public Health System to address the health consequences of climate change in a coordinated manner. The System includes the state and local health departments, and parts of government, academia, health care, professional organizations, non-profits and others whose work relates to public health and/or the environment. This planning effort built a statewide vision with a diverse, large group representing multiple perspectives and expertise. The original Plan's goals and priorities remain relevant. However, the 2016-2021 Plan Update will specify which health outcomes, adaptations, and vulnerable people and places will be the focus of Program activities over this time period.

The Plan Goals are:

ĩ

Goal #1: Climate change will be recognized as a public health issue and integrated into public health practice.

Goal #2: Public health agencies will have the resources, tools and activities for responding to climate change impacts integrated/included in their existing programs.

Goal #3: Vulnerable populations and their needs will be explicitly considered in programs and policies addressing health impacts associated with climate change.

The Priority Health Outcomes of concern are:

1) Heat-related illness (and mortality)

2) Respiratory disease exacerbation (esp. asthma) related to poor air quality and increased pollen

- 3) Water-borne diseases (esp. related to rain events and runoff)
- Vector-borne diseases (Lyme and West Nile)

5) Carbon Monoxide poisoning and other injuries related to extreme weather events



The *MDHHS Climate and Health Program* has monitored the magnitude and distribution of these outcomes in Michigan, identified key vulnerabilities, and characterized the current and projected changes in climate across Michigan. See *Michigan Climate and Health Report* for details (Cameron et. Al, 2015). The Program constructed maps to guide its work with Michigan communities to understand the factors influencing their risk. These maps indicate where we may find the people and places that are most vulnerable, and can help identify risk factors that may be amenable to intervention. The Program has reviewed the literature to determine which interventions have been shown to be effective.

Why we need your input:

Over the next year, the Program will identify and design activities meant to reduce the top three priority health outcomes in vulnerable Michigan communities. These intervention activities will be carried out over the next five years, and evaluated for their effectiveness.

These activities can only succeed if they make sense and are acceptable to the community. We need your local knowledge and expertise to advise us as we choose the activities we will commit to for the next five years. We also need your help in identifying partners who would be willing to work with us to implement the interventions in your communities.

During the activity you will: 1. Review handouts summarizing the health outcomes of most concern, potential vulnerabilities, and examples of interventions. 2. Complete an exercise to identify which interventions are most needed, why they are important, who should be involved, and how they might be implemented.



The MI-CHAP strategic plan and additional Michigan related climate and health information can be found at www.michigan.gov/climateandhealth



Activity 3: Guidance on the MI-CHAP Adaptation Plan Climate Health Adaptation Planning in Michigan

Proposed Adaptation Feedback Activity:

MICHAP needs your input to help determine their activities for the next five years. They must choose and implement interventions to reduce the harm to public health that can occur from the following climate-related environmental conditions: heat waves, poor air quality, and poor water quality.

Your working group will be assigned one of the health outcomes mentioned above to focus on for this exercise. Choose one person to record your groups discussion in the spaces provided.

ĩ

For your group's Health Outcome, consider the following and record the response from the different jurisdictions represented in your group (additional space on health outcome sheet):

1. Is there a need for intervention in your community related to your assigned health outcome? Explain (Consider what vulnerabilities might exist or if there are any currently ongoing activities related to those health outcomes)

Yes - for exposure to swimming i other water rubted uses that come Education of property occupants to how to maintain a water and suptic system. Froper testing of systems 3-system max. m contact w/ e coli.

2. If there is a need, which interventions would you support? (Indicate whether the intervention would be educational, emergency response, landscape changes, or policy **and** any specific intervention examples that you can think of related to that category)

Sup. siner systems for urbonares and monitoring of well' sonitary private residential systems "Point of sole" in spection - County Wide sumer separation systems Fed/State Wodditional

3. Are there partners willing and able to support the intervention(s)? Please list.

Local municipalities Possible Restor/Inspection Conty Health'

4. Are the selected interventions feasible? (Consider political, resource, mandate, or technical capacity realities.)

Ves definately Address it as a way to promote "Pure Michigan' Possible funding measures to help assist las income residents in obtaining improved water systems especially in rural areas Commune Hes Work together with realtons Kealth officials, Acias, and community groups to work Climate Health Adaptation Planning in Michigan to settee **Climate Health** LIAA Adaptation Planning Training for Local Planners and Decision Makers in Michigan the issue

1) Outcome: Heat illness

Background:

Extreme heat causes more deaths in the US than any other extreme weather event. Warmer temperatures and heat waves can lead to heat stress illness, especially in persons whose bodies are already impaired by other health conditions.

Vulnerable People: elderly, low income, with chronic diseases; outdoor workers

<u>Vulnerable Places</u>: urban areas with impervious surfaces, lack of trees or green space, older housing stock, low air conditioner prevalence

Key Partners: Aging services; Emergency planners; Weather media; Community planners

Examples of Potential Interventions:

a) *Educational*: messaging on heat stress recognition and personal protective behaviors; factsheets and handouts; trainings for public, neighborhood leaders, or local officials

b) *Emergency Response*: monitoring Emergency Departments for increasing cases, to trigger health alerts; opening and promoting the use of cooling centers; organizing neighborhood level warnings, neighbor check-ins, or transportation to cooling centers

c) Landscape Actions: reducing urban heat island by increasing tree canopy and green spaces

d) *Policy:* regulations or ordinances to guide infrastructure changes that reduce ambient and indoor heat, such as building codes requiring reflective roofs (zoning ordinance, building codes, health codes, etc.); include green infrastructure requirements to increase tree canopy, green space, other heat island-reducing strategies in master, recreation, or transportation plans

Additional Notes:



F

2) Outcome: Respiratory Conditions

Background:

Particulate and ozone emissions can contribute to poor air quality that makes breathing more difficult, especially for people with asthma or other conditions. Pollen from ragweed and other plants can also trigger breathing problems in allergic individuals. Increasing temperatures are predicted to make both emissions and pollen concentrations worse.

Vulnerable People: young children, elderly, low income, those with cardiorespiratory diseases especially asthma

<u>Vulnerable Places</u>: urban areas, high ozone and particulate areas; areas with high ragweed density or heavy pollen production; high traffic density areas

<u>Key partners</u>: Asthma Program and Coalitions; Weather media; Community Planners; Local Public Health Departments

Examples of Potential Interventions:

a) *Educational*: messaging on protective personal behaviors during poor air quality days; factsheets and handouts; trainings for public, neighborhood leaders, or local officials

b) *Emergency Response*: Emergency Departments and Air Quality monitoring to trigger health alerts, organizing neighborhood level warnings, neighbor check-ins, or transportation to health care; school, athletic and daycare policies restricting outdoor activities during Air Quality Alert days (or should this be under Policy ?

c) Landscape Actions: Pollen/ragweed reduction by regular mowing of public areas; promotion of use of lowallergenic tree and ornamental plantings in public spaces (could these also be local policies)?

c) *Policy*: Clean energy initiatives, Complete Streets (reduction in vehicle traffic emissions by promoting nonmotorized transportation); altering fleet management (reducing vehicle use, filling gas tanks during Alerts)



3) Outcome: Water-borne diseases

Background:

ĩ

Waterborne diseases (WBD) include illnesses caused by pathogens in untreated sewage such as giardiasis, cryptosporidiosis, salmonellosis, etc. Exposure can occur by drinking contaminated water or by exposure via swimming. Also included are Legionellosis, caused by inhalation of mists from contaminated water; and toxicosis from ingesting water containing cyanotoxins produced by Harmful Algal Blooms.

Vulnerable People: very young, elderly, low income, with chronic diseases

<u>Vulnerable Places</u>: high private well & septic use; flood plain; old urban areas w. combined and/or inadequate sewer systems; high livestock density nearby

<u>Key partners</u>: Local Health Department Environmental Health Officers and sanitarians; Watershed Councils; Environmental groups; Community Planners

Examples of Potential Interventions:

a) *Educational:* messaging to promote individual well testing, wellhead protection and septic system maintenance; avoidance of Harmful Algal Blooms; factsheets and handouts; trainings for public, neighborhood leaders, or local officials

b) *Emergency Response*: Monitoring extreme rain events and flooding, Combined Sewer Overflows, and Harmful Algal Blooms to trigger health alerts; monitoring of cases of WBD reported to local health departments

c) Landscape actions: Building rain gardens and bioswales to reduce runoff; install vegetation buffers around agricultural, recreational (golf courses), or residences to reduce runoff

d) *Policy*: Requiring regular inspection/testing of private wells and septic systems; connecting residential areas to community drinking water systems and storm sewer systems; codify green infrastructure (zoning ordinance, building codes, health codes, etc.); include green infrastructure requirements run-off reducing strategies in master, recreation, or transportation plans.

Additional Notes:



F

The MI-CHAP Strategic Plan was developed in 2010 to prepare the Michigan Public Health System to address the health consequences of climate change in a coordinated manner. The System includes the state and local health departments, and parts of government, academia, health care, professional organizations, non-profits and others whose work relates to public health and/or the environment. This planning effort built a statewide vision with a diverse, large group representing multiple perspectives and expertise. The original Plan's goals and priorities remain relevant. However, the 2016-2021 Plan Update will specify which health outcomes, adaptations, and vulnerable people and places will be the focus of Program activities over this time period.

The Plan Goals are:

Goal #1: Climate change will be recognized as a public health issue and integrated into public health practice.

Goal #2: Public health agencies will have the resources, tools and activities for responding to climate change impacts integrated/included in their existing programs.

Goal #3: Vulnerable populations and their needs will be explicitly considered in programs and policies addressing health impacts associated with climate change.

The Priority Health Outcomes of concern are:

1) Heat-related illness (and mortality)

2) Respiratory disease exacerbation (esp. asthma) related to poor air quality and increased pollen

- 3) Water-borne diseases (esp. related to rain events and runoff)
- 4) Vector-borne diseases (Lyme and West Nile)

5) Carbon Monoxide poisoning and other injuries related to extreme weather events



The *MDHHS Climate and Health Program* has monitored the magnitude and distribution of these outcomes in Michigan, identified key vulnerabilities, and characterized the current and projected changes in climate across Michigan. See *Michigan Climate and Health Report* for details (Cameron et. Al, 2015). The Program constructed maps to guide its work with Michigan communities to understand the factors influencing their risk. These maps indicate where we may find the people and places that are most vulnerable, and can help identify risk factors that may be amenable to intervention. The Program has reviewed the literature to determine which interventions have been shown to be effective.

Why we need your input:

Over the next year, the Program will identify and design activities meant to reduce the top three priority health outcomes in vulnerable Michigan communities. These intervention activities will be carried out over the next five years, and evaluated for their effectiveness.

These activities can only succeed if they make sense and are acceptable to the community. We need your local knowledge and expertise to advise us as we choose the activities we will commit to for the next five years. We also need your help in identifying partners who would be willing to work with us to implement the interventions in your communities.

During the activity you will: 1. Review handouts summarizing the health outcomes of most concern, potential vulnerabilities, and examples of interventions. 2. Complete an exercise to identify which interventions are most needed, why they are important, who should be involved, and how they might be implemented.



The MI-CHAP strategic plan and additional Michigan related climate and health information can be found at www.michigan.gov/climateandhealth



Activity 3: Guidance on the MI-CHAP Adaptation Plan Climate Health Adaptation Planning in Michigan

Proposed Adaptation Feedback Activity:

MICHAP needs your input to help determine their activities for the next five years. They must choose and implement interventions to reduce the harm to public health that can occur from the following climate-related environmental conditions: heat waves, poor air quality, and poor water quality.

Your working group will be assigned one of the health outcomes mentioned above to focus on for this exercise. **Choose one person to record your groups discussion in the spaces provided.**

For your group's Health Outcome, consider the following and record the response from the different jurisdictions represented in your group (additional space on health outcome sheet):

- 1. Is there a need for intervention in your community related to your assigned health outcome? Explain (Consider what vulnerabilities might exist or if there are any currently ongoing activities related to those health outcomes)
- 2. If there is a need, which interventions would you support? (Indicate whether the intervention would be educational, emergency response, landscape changes, or policy **and** any specific intervention examples that you can think of related to that category)

- 3. Are there partners willing and able to support the intervention(s)? Please list.
- 4. Are the selected interventions feasible? (Consider political, resource, mandate, or technical capacity realities.)



Climate Health Adaptation Planning in Michigan

1) Outcome: Heat illness

Background:

Extreme heat causes more deaths in the US than any other extreme weather event. Warmer temperatures and heat waves can lead to heat stress illness, especially in persons whose bodies are already impaired by other health conditions.

Vulnerable People: elderly, low income, with chronic diseases; outdoor workers

<u>Vulnerable Places</u>: urban areas with impervious surfaces, lack of trees or green space, older housing stock, low air conditioner prevalence

Key Partners: Aging services; Emergency planners; Weather media; Community planners

Examples of Potential Interventions:

a) *Educational*: messaging on heat stress recognition and personal protective behaviors; factsheets and handouts; trainings for public, neighborhood leaders, or local officials

b) *Emergency Response*: monitoring Emergency Departments for increasing cases, to trigger health alerts; opening and promoting the use of cooling centers; organizing neighborhood level warnings, neighbor check-ins, or transportation to cooling centers

c) Landscape Actions: reducing urban heat island by increasing tree canopy and green spaces

d) *Policy:* regulations or ordinances to guide infrastructure changes that reduce ambient and indoor heat, such as building codes requiring reflective roofs (zoning ordinance, building codes, health codes, etc.); include green infrastructure requirements to increase tree canopy, green space, other heat island-reducing strategies in master, recreation, or transportation plans



2) Outcome: Respiratory Conditions

Background:

Particulate and ozone emissions can contribute to poor air quality that makes breathing more difficult, especially for people with asthma or other conditions. Pollen from ragweed and other plants can also trigger breathing problems in allergic individuals. Increasing temperatures are predicted to make both emissions and pollen concentrations worse.

<u>Vulnerable People</u>: young children, elderly, low income, those with cardiorespiratory diseases especially asthma

<u>Vulnerable Places</u>: urban areas, high ozone and particulate areas; areas with high ragweed density or heavy pollen production; high traffic density areas

<u>Key partners</u>: Asthma Program and Coalitions; Weather media; Community Planners; Local Public Health Departments

Examples of Potential Interventions:

a) *Educational*: messaging on protective personal behaviors during poor air quality days; factsheets and handouts; trainings for public, neighborhood leaders, or local officials

b) *Emergency Response*: Emergency Departments and Air Quality monitoring to trigger health alerts, organizing neighborhood level warnings, neighbor check-ins, or transportation to health care; school, athletic and daycare policies restricting outdoor activities during Air Quality Alert days (or should this be under Policy ?

c) *Landscape Actions*: Pollen/ragweed reduction by regular mowing of public areas; promotion of use of lowallergenic tree and ornamental plantings in public spaces (could these also be local policies)?

c) *Policy*: Clean energy initiatives, Complete Streets (reduction in vehicle traffic emissions by promoting nonmotorized transportation); altering fleet management (reducing vehicle use, filling gas tanks during Alerts)

Additional Notes:

I would love to see active transportation initiatives x initiatives x



۲

3) Outcome: Water-borne diseases

Background:

Waterborne diseases (WBD) include illnesses caused by pathogens in untreated sewage such as giardiasis, cryptosporidiosis, salmonellosis, etc. Exposure can occur by drinking contaminated water or by exposure via swimming. Also included are Legionellosis, caused by inhalation of mists from contaminated water; and toxicosis from ingesting water containing cyanotoxins produced by Harmful Algal Blooms.

Vulnerable People: very young, elderly, low income, with chronic diseases

<u>Vulnerable Places</u>: high private well & septic use; flood plain; old urban areas w. combined and/or inadequate sewer systems; high livestock density nearby

<u>Key partners</u>: Local Health Department Environmental Health Officers and sanitarians; Watershed Councils; Environmental groups; Community Planners

Examples of Potential Interventions:

a) *Educational:* messaging to promote individual well testing, wellhead protection and septic system maintenance; avoidance of Harmful Algal Blooms; factsheets and handouts; trainings for public, neighborhood leaders, or local officials

b) *Emergency Response*: Monitoring extreme rain events and flooding, Combined Sewer Overflows, and Harmful Algal Blooms to trigger health alerts; monitoring of cases of WBD reported to local health departments

c) Landscape actions: Building rain gardens and bioswales to reduce runoff; install vegetation buffers around agricultural, recreational (golf courses), or residences to reduce runoff

d) *Policy*: Requiring regular inspection/testing of private wells and septic systems; connecting residential areas to community drinking water systems and storm sewer systems; codify green infrastructure (zoning ordinance, building codes, health codes, etc.); include green infrastructure requirements run-off reducing strategies in master, recreation, or transportation plans.



The MI-CHAP Strategic Plan was developed in 2010 to prepare the Michigan Public Health System to address the health consequences of climate change in a coordinated manner. The System includes the state and local health departments, and parts of government, academia, health care, professional organizations, non-profits and others whose work relates to public health and/or the environment. This planning effort built a statewide vision with a diverse, large group representing multiple perspectives and expertise. The original Plan's goals and priorities remain relevant. However, the 2016-2021 Plan Update will specify which health outcomes, adaptations, and vulnerable people and places will be the focus of Program activities over this time period.

The Plan Goals are:

Goal #1: Climate change will be recognized as a public health issue and integrated into public health practice.

Goal #2: Public health agencies will have the resources, tools and activities for responding to climate change impacts integrated/included in their existing programs.

Goal #3: Vulnerable populations and their needs will be explicitly considered in programs and policies addressing health impacts associated with climate change.

The Priority Health Outcomes of concern are:

1) Heat-related illness (and mortality)

2) Respiratory disease exacerbation (esp. asthma) related to poor air quality and increased pollen

- 3) Water-borne diseases (esp. related to rain events and runoff)
- 4) Vector-borne diseases (Lyme and West Nile)

5) Carbon Monoxide poisoning and other injuries related to extreme weather events



The *MDHHS Climate and Health Program* has monitored the magnitude and distribution of these outcomes in Michigan, identified key vulnerabilities, and characterized the current and projected changes in climate across Michigan. See *Michigan Climate and Health Report* for details (Cameron et. Al, 2015). The Program constructed maps to guide its work with Michigan communities to understand the factors influencing their risk. These maps indicate where we may find the people and places that are most vulnerable, and can help identify risk factors that may be amenable to intervention. The Program has reviewed the literature to determine which interventions have been shown to be effective.

Why we need your input:

Over the next year, the Program will identify and design activities meant to reduce the top three priority health outcomes in vulnerable Michigan communities. These intervention activities will be carried out over the next five years, and evaluated for their effectiveness.

These activities can only succeed if they make sense and are acceptable to the community. We need your local knowledge and expertise to advise us as we choose the activities we will commit to for the next five years. We also need your help in identifying partners who would be willing to work with us to implement the interventions in your communities.

During the activity you will: 1. Review handouts summarizing the health outcomes of most concern, potential vulnerabilities, and examples of interventions. 2. Complete an exercise to identify which interventions are most needed, why they are important, who should be involved, and how they might be implemented.



The MI-CHAP strategic plan and additional Michigan related climate and health information can be found at www.michigan.gov/climateandhealth



Activity 3: Guidance on the MI-CHAP Adaptation Plan Climate Health Adaptation Planning in Michigan

Proposed Adaptation Feedback Activity:

MICHAP needs your input to help determine their activities for the next five years. They must choose and implement interventions to reduce the harm to public health that can occur from the following climate-related environmental conditions: heat waves, poor air quality, and poor water quality.

Your working group will be assigned one of the health outcomes mentioned above to focus on for this exercise. **Choose one person to record your groups discussion in the spaces provided.**

For your group's Health Outcome, consider the following and record the response from the different jurisdictions represented in your group (additional space on health outcome sheet):

- 1. Is there a need for intervention in your community related to your assigned health outcome? Explain (Consider what vulnerabilities might exist or if there are any currently ongoing activities related to those health outcomes)
 - 1. Flooding of combined securis General 1/20 Contramination 2. Septice Disposal Systems - priver invasive species 3. B PWDS Containation
- 2. If there is a need, which interventions would you support? (Indicate whether the intervention would be educational, emergency response, landscape changes, or policy **and** any specific intervention examples that you can think of related to that category)

3. Are there partners willing and able to support the intervention(s)? Please list.

4. Are the selected interventions feasible? (Consider political, resource, mandate, or technical capacity realities.)



1) Outcome: Heat illness

Background:

Extreme heat causes more deaths in the US than any other extreme weather event. Warmer temperatures and heat waves can lead to heat stress illness, especially in persons whose bodies are already impaired by other health conditions.

Vulnerable People: elderly, low income, with chronic diseases; outdoor workers

<u>Vulnerable Places</u>: urban areas with impervious surfaces, lack of trees or green space, older housing stock, low air conditioner prevalence

Key Partners: Aging services; Emergency planners; Weather media; Community planners

Examples of Potential Interventions:

a) *Educational*: messaging on heat stress recognition and personal protective behaviors; factsheets and handouts; trainings for public, neighborhood leaders, or local officials

b) *Emergency Response*: monitoring Emergency Departments for increasing cases, to trigger health alerts; opening and promoting the use of cooling centers; organizing neighborhood level warnings, neighbor check-ins, or transportation to cooling centers

c) Landscape Actions: reducing urban heat island by increasing tree canopy and green spaces

d) *Policy:* regulations or ordinances to guide infrastructure changes that reduce ambient and indoor heat, such as building codes requiring reflective roofs (zoning ordinance, building codes, health codes, etc.); include green infrastructure requirements to increase tree canopy, green space, other heat island-reducing strategies in master, recreation, or transportation plans





2) Outcome: Respiratory Conditions

Background:

Particulate and ozone emissions can contribute to poor air quality that makes breathing more difficult, especially for people with asthma or other conditions. Pollen from ragweed and other plants can also trigger breathing problems in allergic individuals. Increasing temperatures are predicted to make both emissions and pollen concentrations worse.

Vulnerable People: young children, elderly, low income, those with cardiorespiratory diseases especially asthma

<u>Vulnerable Places</u>: urban areas, high ozone and particulate areas; areas with high ragweed density or heavy pollen production; high traffic density areas

<u>Key partners</u>: Asthma Program and Coalitions; Weather media; Community Planners; Local Public Health Departments

Examples of Potential Interventions:

a) *Educational*: messaging on protective personal behaviors during poor air quality days; factsheets and handouts; trainings for public, neighborhood leaders, or local officials

b) *Emergency Response*: Emergency Departments and Air Quality monitoring to trigger health alerts, organizing neighborhood level warnings, neighbor check-ins, or transportation to health care; school, athletic and daycare policies restricting outdoor activities during Air Quality Alert days (or should this be under Policy ?

c) *Landscape Actions*: Pollen/ragweed reduction by regular mowing of public areas; promotion of use of lowallergenic tree and ornamental plantings in public spaces (could these also be local policies)?

c) *Policy*: Clean energy initiatives, Complete Streets (reduction in vehicle traffic emissions by promoting nonmotorized transportation); altering fleet management (reducing vehicle use, filling gas tanks during Alerts)



3) Outcome: Water-borne diseases

Background:

Waterborne diseases (WBD) include illnesses caused by pathogens in untreated sewage such as giardiasis, cryptosporidiosis, salmonellosis, etc. Exposure can occur by drinking contaminated water or by exposure via swimming. Also included are Legionellosis, caused by inhalation of mists from contaminated water; and toxicosis from ingesting water containing cyanotoxins produced by Harmful Algal Blooms.

Vulnerable People: very young, elderly, low income, with chronic diseases

<u>Vulnerable Places</u>: high private well & septic use; flood plain; old urban areas w. combined and/or inadequate sewer systems; high livestock density nearby

<u>Key partners</u>: Local Health Department Environmental Health Officers and sanitarians; Watershed Councils; Environmental groups; Community Planners

Examples of Potential Interventions:

a) *Educational:* messaging to promote individual well testing, wellhead protection and septic system maintenance; avoidance of Harmful Algal Blooms; factsheets and handouts; trainings for public, neighborhood leaders, or local officials

b) *Emergency Response*: Monitoring extreme rain events and flooding, Combined Sewer Overflows, and Harmful Algal Blooms to trigger health alerts; monitoring of cases of WBD reported to local health departments

c) Landscape actions: Building rain gardens and bioswales to reduce runoff; install vegetation buffers around agricultural, recreational (golf courses), or residences to reduce runoff

d) *Policy*: Requiring regular inspection/testing of private wells and septic systems; connecting residential areas to community drinking water systems and storm sewer systems; codify green infrastructure (zoning ordinance, building codes, health codes, etc.); include green infrastructure requirements run-off reducing strategies in master, recreation, or transportation plans.

Additional Notes:



H

Beventrandor

1. Deseribe your interest in the	e training:		
Planning Commissioner	Community planner	🗆 Student	🗆 Local Official
Public Health official	□ Other (Please Describe):		
2. Did you gain any new inform	nation or ideas during the session	? Yes 🗆 No	
3. What information was most	useful to you?		
I found all of	this very helpful	, I dou'th	ave
MUCH exposu	re to I iso	mes surrour	raine.
the climate	e and now the	# should be	informing
decisions we	will make mon	ing forward 1	of our matter plan
4. How could we have made the	his training more effective? $\mathcal{P}^{(1)}$	OCESSP ZOUIL	opplanetc. 1
	nk additional	Line of	C. FILA
T actual Thin		TITLE UNG	TUTHE
aus cursion	- WOULD WARDING	no malle M	ll
Training er	ren better.		
0			
5. How did you hear about thi	s training? Plannir	ng commissio	n
		J	

Climate Health Adaptation Planning in Michigan

Training for Local Planners and Decision Makers



1. Describe your interest in the training:

□ Local Official Planning Commissioner Community planner □ Student S Other (Please Describe): Environmental group Public Health official 2. Did you gain any new information or ideas during the session? X Yes D No 3. What information was most useful to you? Ideas for consideration dor.

4. How could we have made this training more effective?

the how this I vas improved in

5. How did you hear about this training? Marcy Hamilton with SWMPC

Climate Health Adaptation Planning in Michigan *Training for Local Planners and Decision Makers*



1. Describe your interest in the training:							
 Planning Commissioner Public Health official 	 Community planner Other (Please Describe): 	X Student	🗖 Local Official				
2. Did you gain any new informa	ation or ideas during the session?	🗆 Yes 🗌 No					
the written reso	3. What information was most useful to you? -the written resourses and examples were so keep helpful For potential models for the community						
4. How could we have made this training more effective?							
5. How did you hear about this	training? GUSO St	2FF					

Climate Health Adaptation Planning in Michigan

Training for Local Planners and Decision Makers



1. Describe your interest in the	e training:			
🔁 Planning Commissioner 🗆 Public Health official	□ Community planner □ Other (Please Describe):	🗆 Student		🗆 Local Official
2. Did you gain any new inform	nation or ideas during the session?	🔀 Yes	🗆 No	
3. What information was most	·	0		
Ammo For déseu	ssing clinick change			
4. How could we have made the	his training more effective?			
Maybe 4 hrs. instead of 3				
5. How did you hear about this training?				

Climate Health Adaptation Planning in Michigan

Training for Local Planners and Decision Makers



1. Describe your interest in the training:						
 Planning Commissioner Public Health official 	∑Community planner □ Other (Please Describe):	🗆 Student		🗆 Local Official		
2. Did you gain any new inform	ation or ideas during the session?	W es	🗆 No			
3. What information was most - (1000) (listurnin (Jonnich):	useful to you? Learned about climate	- chita	0 Lay 5 f	o logge he		
4. How could we have made th	is training more effective?					
5. How did you hear about this	training? Email					

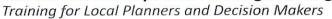
Climate Health Adaptation Planning in Michigan

Training for Local Planners and Decision Makers



1, Describe your interest in the	training:		
Planning Commissioner	Community planner	🗆 Student	□ Local Official
Public Health official	Other (Please Describe):		
2. Did you gain any new inform	nation or ideas during the session?	Yes 🗆 No	
3. What information was most	useful to you?		
sources of data	n map	Lin Phi	trens
penny 5t	yes / Trilling to	othing	,,,,,,,,,,,,,,,,,,,,,,,,,,,,,,,,,,,,,,,
- 7MS mee		pining to	me-
4. How could we have made th	is training more effective?		
		Rear and the second	
-			
5. How did you hear about this	straining? email		

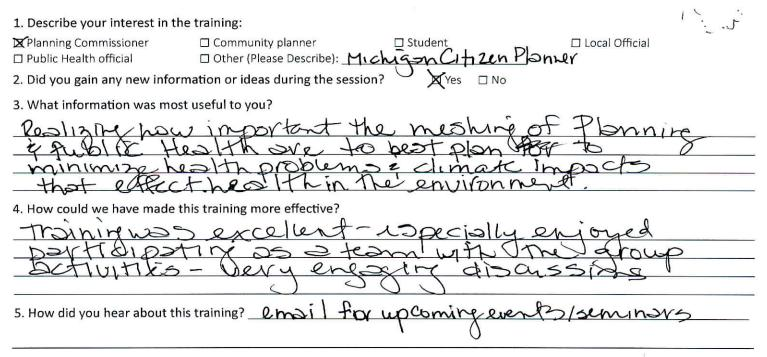
Climate Health Adaptation Planning in Michigan





1. Describe your interest in the	training:				
 Planning Commissioner Public Health official 	 Community planner Other (Please Describe): 	□ Student		Local Official	
2. Did you gain any new inform	ation or ideas during the session?	🕅 Yes	No No		
3. What information was most	useful to you?				
TALKING WITH STHER	PLANDIC COMMISSION	Ens From	THEL	ToursHips	
4. How could we have made thi	s training more effective?				
5. How did you hear about this training? Citra Plance NEWS					
				Pilie TARRIHELA -	
	ation Planning in Michigan ers and Decision Makers			LIAA	

1. Describe your interest in t	he training:					
Planning Commissioner	□ Community planner □ Other (Please Describe):	v planner 🛛 🗆 Student se Describe):		Local Official		
2. Did you gain any new info	rmation or ideas during the sessi	on? 🕅 Yes 🗆 No	þ			
3. What information was mo	st useful to you?					
Cumpte TRI	BN12/00/ - 201/116	AT HEATTH	ASPECT IN F	DLANNING		
4. How could we have made	this training more effective?					
5. How did you hear about th	nis training? <u>C.T</u>), D .				
	otation Planning in Michig	an	LIAA	Climate Health Adaptation Planning In Michigan		



Climate Health Adaptation Planning in Michigan

Training for Local Planners and Decision Makers

